Northeast Regional Planning Body

Natural Resources Workshop





 Inform options for characterizing marine mammal, sea turtle, bird, and fish distribution and abundance for use in ocean planning.
(Action 1-1 under the Healthy Ocean and Coastal Ecosystems Goal)

• Discuss a review of existing regional efforts to identify areas of ecological importance or measure the health of the marine system and consider the applicability of such assessments for ocean planning.

(Action 1-2 under the Healthy Ocean and Coastal Ecosystems Goal)



Northeast Regional Planning Goals

- Healthy Ocean and Coastal Ecosystems
- Effective Decision-Making
- Compatibility Among Past, Current and Future Ocean Uses



Goal: Effective Decision Making

- Not today's focus, but progress under this goal informs natural resource characterization
- Objective I: Enhance inter-agency coordination
- Objective III: Incorporate products into existing decision-making



Goal: Effective Decision Making

- Initial discussions to date:
 - Regional data as context
 - Additional focus/prioritization of subset of data related to existing authorities - many that relate to today's discussion
- Summer: Continue agency discussions; engage industry and environmental groups
- Fall: Workshop; public meetings
- November: RPB determines next steps



Objectives:

- I. Characterize the ecosystem, economy and cultural resources
- II. Support existing restoration and conservation programs
- III. Develop regional ocean science plan



<u>Progress on Action 1-1</u>: Marine Life Distribution and Abundance

- Focus: Marine mammals, sea turtles, birds, and fish
- RFP: Selected Duke, NOAA NCCOS, NOAA NEFSC the Marine Data and Analysis Team (MDAT)
- Inventory of datasets, products and their applications
- Identified options and key decisions for product development



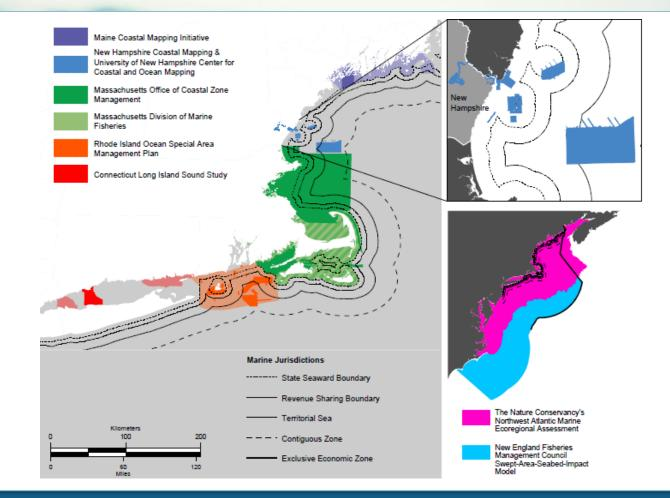
<u>2014 Timeline Action 1-1</u>: Marine Life Distribution and Abundance

- Summer/Fall:
 - Expert working groups inform product development
 - Webinars and other opportunities to stay engaged
- Oct: Public meetings
- Nov: Update and next steps at RPB meeting

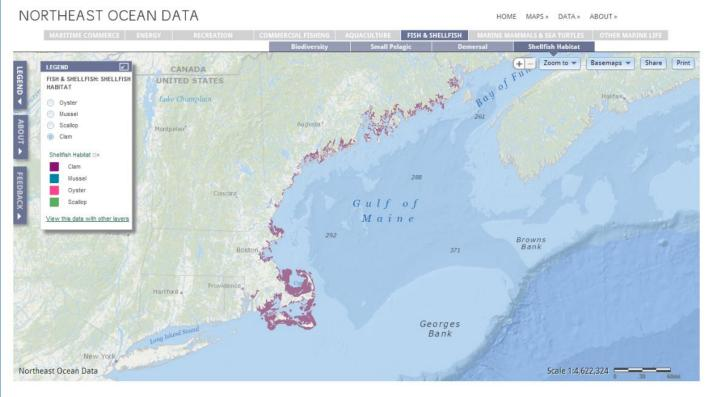


Other Natural Resource Information:

Habitat Classification



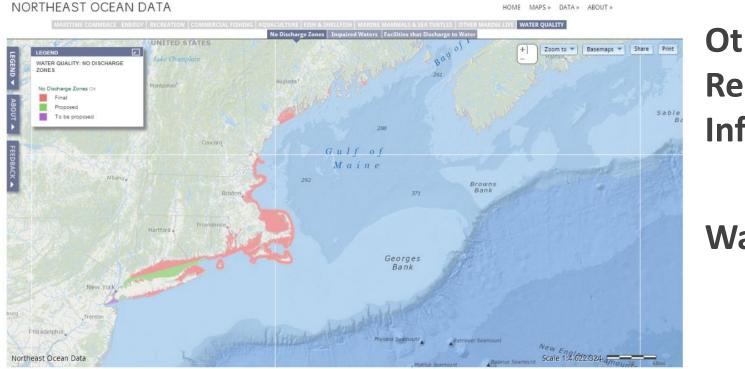




Other Natural Resource Information:

Shellfish Habitat

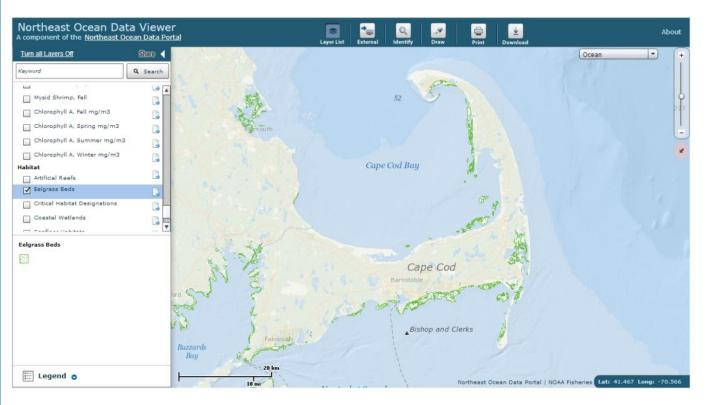




Other Natural Resource Information:

Water Quality





Other Natural Resource Information:

Eelgrass



NORTHEAST OCEAN DATA

Maps and data for ocean planning in the northeastern United States



DATA EXPLORER



Use the Data Explorer to view any dataset or to select a combination of datasets to view on a single map.

MAP OF THE MONTH



Shellfish Management Areas June 2014 Shellfish growing and classification areas in the northeastern states

NEWS

New Interactive Maps of Water Quality in the Northeast June 23, 2014

Video: Guided Tour of Northeast Ocean Data Website and Maps June 12, 2014

New and Updated Data on Shipping Activity and Shellfish Habitat Mar 12, 2014

<u>Action 1-2</u>: Ecological importance and ecosystem health

- Reviewed existing assessments in the region, focusing on their management application
- Today/Summer/Fall:
 - Consider the applicability of these assessments to regional ocean planning goals
 - Understand challenges
 - Determine additional information necessary to develop options for RPB consideration
- October public meetings; November RPB meeting

